## **Tree Cover** Status & Change FOR HOWARD COUNTY, MD

### 49.6%

## \$29.1 Million

**Total Percent** of County with Tree Cover **Annual Benefits** provided by Tree Cover (in reduced air pollution, stormwater, & carbon dioxide)

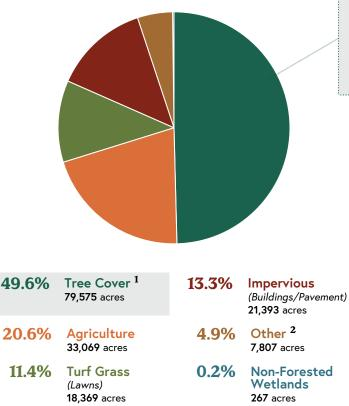
#### -795 Acres

**Net Loss** of Tree Cover on Developed Lands, 2013 to 2018

# What is the land use/land cover breakdown in your county?

#### 160,479 ACRES OF LAND AREA

IN HOWARD COUNTY



- 1 . Tree cover includes all trees occurring on all land uses, such as individual trees found over turf, impervious, agricultural, wetlands, or other lands. It also includes areas of "forest," defined in this dataset as patches of tree cover 1 acre or greater, with a minimum patch width of 240 feet.
- Other includes a mixture of non-treed land uses not captured in the main pie chart categories. See the <u>Data Guide</u> for detailed definitions of "other" and all the land use categories.

Land use/land cover statistics were generated based on 2018 imagery using the 2022 edition of the <u>Chesapeake Bay Land Use and Land Cover</u> Database.

# Where does tree cover occur in your county?63.6%<br/>is in forest<br/>(50,590 acres)3.7%<br/>is over impervious<br/>(2,940 acres)27.4%<br/>is over turf grass<br/>(21,788 acres)5.3%<br/>is other tree cover<br/>(4,257 acres)

## What are some benefits of tree cover in your county?



**Total Air Pollution Removal Value 5.5 Million Ibs** removed annually **\$5.8 Million** saved annually Total air pollution removal includes CO, NO<sub>2</sub>, O<sub>3</sub>, SO<sub>2</sub>, and Particulate Matter (PM2.5, PM10).





Carbon Sequestered Value 105,000 tons removed annually \$19.6 million saved annually

Calculated based on 2018 tree cover data using: *landscape.itreetools.org* 







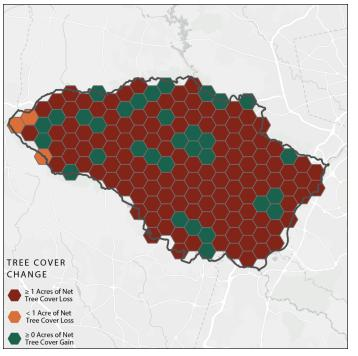






#### How is tree cover changing on

developed and developing lands?

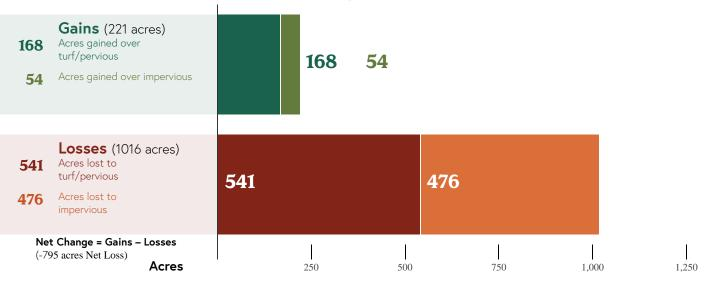


Understanding how your tree cover changes over time can inform the sustainable management of forests and community trees. The map to the left shows where your county has lost and gained tree cover from 2013 to 2018, focusing on land that is already or newly developed.

Tree cover can be lost quickly due to human activities (e.g., construction) or natural events (e.g., severe weather).

Tree cover can be gradually increased through tree planting and natural regrowth, but these gains may take 10-15 years to be detected in high resolution imagery.

Since mature, healthy trees provide significantly greater community benefits than newly planted trees, it is important to both preserve existing tree cover and seek opportunities to grow new trees and forests. Local land use planning, ordinances, and tree programs play a critical role!



#### Tree Cover Change on developed/developing lands (2013–2018)

Learn More: Chesapeake Tree Canopy Network Links to county fact sheets, user guides, map viewers, datasets, and more **Tree Equity Score** Explore maps of how tree benefits are distributed across communities Capitalizing on the Benefits of Trees A slideshow for local leaders featuring tree benefits, case studies and resources

State Urban and Community Forestry Assistance (Maryland Website)









